# Route: BV 07 Run: HSE/CJC 07 AM

Route: BV 07 Operator: Gov (Baie Verte)

Vehicle: 009-17 Description:

Schools: Cape John Collegiate (153) , Hillside Elementary (154)

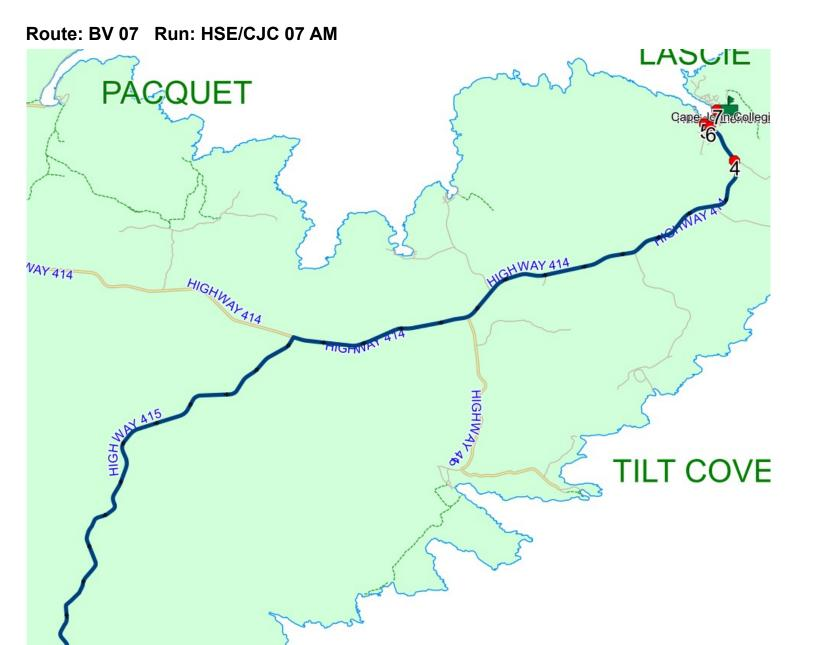
Run: HSE/CJC 07 AM

Schools: Cape John Collegiate, Hillside Elementary

Effective: 2025-04-16

# Arrival	Departure	Description	
1	7:39 AM	MAIN ST & LOOP ROAD; NIPPERS HARBOUR	Effective: 2025-04-16
2	7:40 AM	POST OFFICE	Effective: 2025-04-16
3	7:42 AM	HIGHWAY 415 & BROOKSIDE RD	Effective: 2025-04-16
4	8:15 AM	HIGHWAY 414 & OLD SITE RD; LASCIE	Effective: 2025-04-16
5	8:18 AM	WATER ST; LASCIE & MARTINS HILL; LASCIE	Effective: 2025-04-16
6 8:21 AM	8:22 AM	WATER ST; LASCIE & STAKES POND RD; LASCIE	Effective: 2025-04-16
7 8:25 AM	8:26 AM	UNITED CHURCH PARKING LOT - CHURCH RD; LASCIE	Effective: 2025-04-16
8 8:28 AM	8:31 AM	Hillside Elementary/Cape John Collegiate Driveway	

Generated: 2025-04-11 2:58 PM 1 of 12



Generated: 2025-04-11 2:58 PM 2 of 12

### Route: BV 07 Run: HSE/CJC 07 PM

Route: BV 07 Operator: Gov (Baie Verte)

Vehicle: 009-17 Description:

Schools: Cape John Collegiate (153), Hillside Elementary (154)

Run: HSE/CJC 07 PM

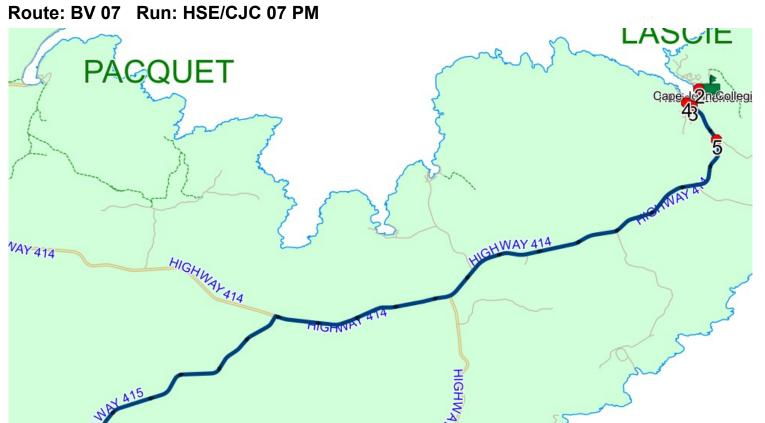
Schools: Cape John Collegiate, Hillside Elementary

Effective: 2025-04-16

#	Arrival	Departure	Description	
1	2:55 PM	3:05 PM	Hillside Elementary/Cape John Collegiate Driveway	
2	3:07 PM	3:08 PM	UNITED CHURCH PARKING LOT - CHURCH RD; LASCIE	Effective: 2025-04-16
3	3:10 PM	3:11 PM	WATER ST; LASCIE & STAKES POND RD; LASCIE	Effective: 2025-04-16
4	3:12 PM	3:13 PM	WATER ST; LASCIE & MARTINS HILL; LASCIE	Effective: 2025-04-16
5	3:18 PM		HIGHWAY 414 & OLD SITE RD; LASCIE	Effective: 2025-04-16
6	3:51 PM		HIGHWAY 415 & BROOKSIDE RD	Effective: 2025-04-16
7	3:52 PM	3:53 PM	POST OFFICE	Effective: 2025-04-16
8	3:54 PM		MAIN ST & LOOP ROAD; NIPPERS HARBOUR	Effective: 2025-04-16

Generated: 2025-04-11 2:58 PM 4 of 12

**Route Summary NLSch**ols



**TILT COVE** 

Generated: 2025-04-11 2:58 PM 5 of 12

### Route: BV 08 Run: HSE/CJC 08 AM

Route: BV 08 Operator: Gov (Baie Verte)

Vehicle: 437-20 Description:

Schools: Cape John Collegiate (153), Hillside Elementary (154)

Run: HSE/CJC 08 AM Description: Harbour Round / Brent's Cove

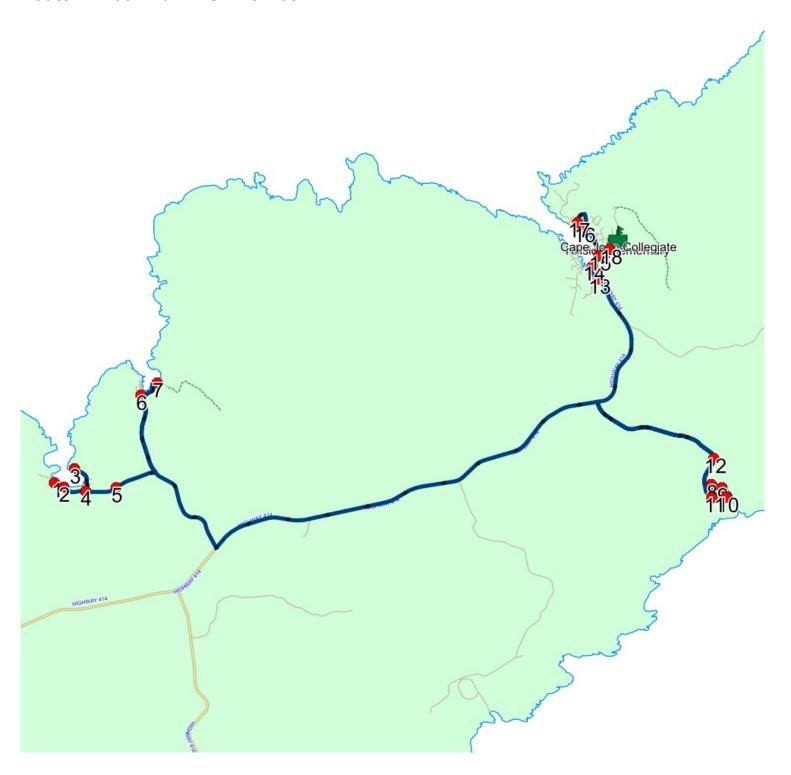
Schools: Cape John Collegiate, Hillside Elementary

Effective: 2025-04-16

#	Arrival	Departure	Description	
1		7:35 AM	COVE - HARBOUR ROUND	Effective: 2025-04-16
2		7:35 AM	A & T GROCERY - HARBOUR ROUND	Effective: 2025-04-16
3		7:38 AM	NORTH SIDE TURNAROUND	Effective: 2025-04-16
4	7:40 AM	7:41 AM	PAYNE'S LN	Effective: 2025-04-16
5		7:42 AM	3RD HOUSE LEAVING TOWN	Effective: 2025-04-16
6		7:47 AM	JML ENTERPRISES	Effective: 2025-04-16
7		7:49 AM	RC PARISH	Effective: 2025-04-16
8		8:10 AM	PAST WOODEN BRIDGE	Effective: 2025-04-16
9		8:11 AM	PLAYGROUND	Effective: 2025-04-16
10		8:12 AM	WELSHMAN'S STORE	Effective: 2025-04-16
11		8:13 AM	J & C MECHANICAL	Effective: 2025-04-16
12		8:15 AM	PENTECOSTAL CHURCH	Effective: 2025-04-16
13	8:23 AM	8:24 AM	HIGHWAY 414; LASCIE & UNION JACK AVE; LASCIE	Effective: 2025-04-16
14	8:24 AM	8:25 AM	WATER ST; LASCIE & SAMS LANE; LASCIE	Effective: 2025-04-16
15	8:25 AM	8:26 AM	WATER ST; LASCIE & BUDGELLS LANE; LASCIE	Effective: 2025-04-16
16	8:27 AM	8:28 AM	WATER ST; LASCIE & FOSTER WARD RD; LASCIE	Effective: 2025-04-16
17	8:28 AM	8:29 AM	WATER ST; LASCIE & RECREATION RD; LASCIE	Effective: 2025-04-16
18	8:33 AM	8:34 AM	BUDGELLS LANE; LASCIE & CRITCHES LANE; LASCIE	Effective: 2025-04-16
19	8:35 AM	8:38 AM	Hillside Elementary/Cape John Collegiate Driveway	

Generated: 2025-04-11 2:58 PM 7 of 12

# Route: BV 08 Run: HSE/CJC 08 AM



Generated: 2025-04-11 2:58 PM 8 of 12

# Route: BV 08 Run: HSE/CJC 08 PM

Route: BV 08 Operator: Gov (Baie Verte)

Vehicle: 437-20 Description:

Schools: Cape John Collegiate (153), Hillside Elementary (154)

Run: HSE/CJC 08 PM Description: Harbour Round / Brent's Cove

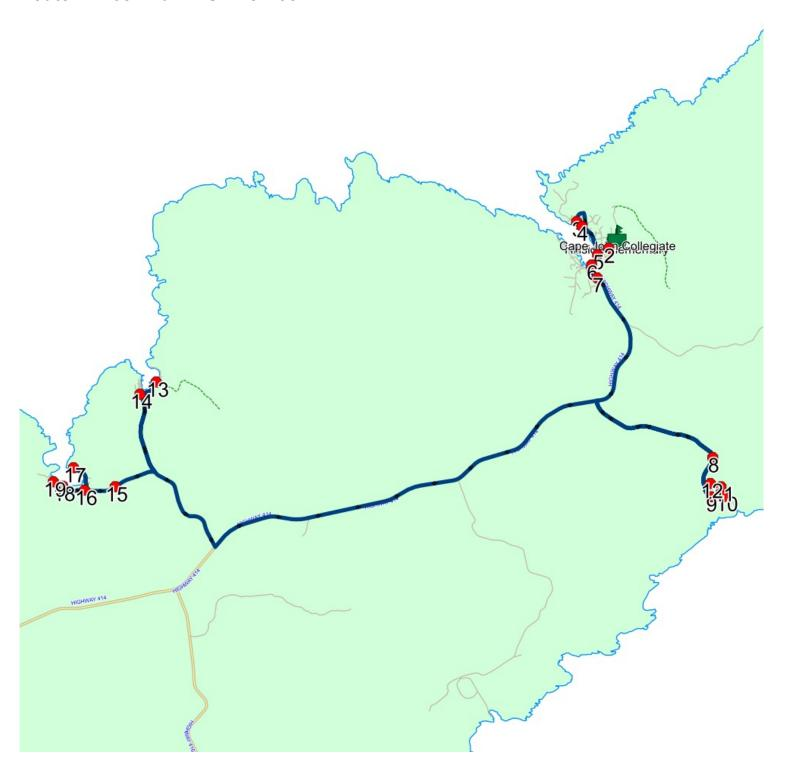
Schools: Cape John Collegiate, Hillside Elementary

Effective: 2025-04-16

	A	D	December (1999)	
#	Arrival	Departure	Description	
1	2:55 PM	3:05 PM	Hillside Elementary/Cape John Collegiate Driveway	
2	3:06 PM	3:07 PM	BUDGELLS LANE; LASCIE & CRITCHES LANE; LASCIE	Effective: 2025-04-16
3	3:09 PM	3:10 PM	WATER ST; LASCIE & RECREATION RD; LASCIE	Effective: 2025-04-16
4	3:12 PM	3:13 PM	WATER ST; LASCIE & FOSTER WARD RD; LASCIE	Effective: 2025-04-16
5	3:14 PM	3:15 PM	WATER ST; LASCIE & BUDGELLS LANE; LASCIE	Effective: 2025-04-16
6	3:15 PM	3:16 PM	WATER ST; LASCIE & SAMS LANE; LASCIE	Effective: 2025-04-16
7	3:17 PM		HIGHWAY 414; LASCIE & UNION JACK AVE; LASCIE	Effective: 2025-04-16
8	3:26 PM		PENTECOSTAL CHURCH	Effective: 2025-04-16
9	3:28 PM	3:29 PM	J & C MECHANICAL	Effective: 2025-04-16
10	3:29 PM	3:30 PM	WELSHMAN'S STORE	Effective: 2025-04-16
11	3:31 PM		PLAYGROUND	Effective: 2025-04-16
12	3:31 PM	3:32 PM	PAST WOODEN BRIDGE	Effective: 2025-04-16
13	3:51 PM	3:52 PM	RC PARISH	Effective: 2025-04-16
14	3:54 PM	3:55 PM	JML ENTERPRISES	Effective: 2025-04-16
15	3:58 PM	3:59 PM	3RD HOUSE LEAVING TOWN	Effective: 2025-04-16
16	4:00 PM	4:01 PM	PAYNE'S LN	Effective: 2025-04-16
17	4:03 PM		NORTH SIDE TURNAROUND	Effective: 2025-04-16
18	4:05 PM		A & T GROCERY - HARBOUR ROUND	Effective: 2025-04-16
19	4:06 PM		COVE - HARBOUR ROUND	Effective: 2025-04-16

Generated: 2025-04-11 2:58 PM 10 of 12

Route: BV 08 Run: HSE/CJC 08 PM



Generated: 2025-04-11 2:58 PM 11 of 12