End Time: 8:32 AM

### Route: BV 11 Run: IRH 11 AM

**Stops:** 15

Route: BV 11 Operator: Gov (Baie Verte)

Vehicle: 332-15 Description:

Schools: Indian River High School (171)

Run: IRH 11 AM Description:

Schools: Indian River High School

	A'	D	Provide the
#	Arrival	Departure	Description
1		7:54 AM	MAIN ST & BOYLES LANE
2	7:54 AM	7:55 AM	114 MAIN ST
3		7:56 AM	SPRING COVE RD & HIGHWAY 380
4		7:57 AM	10 HIGHWAY 380
5		7:58 AM	51 MAIN ST
6		7:59 AM	MAIN ST & PREMIER DR
7		8:01 AM	48 ASPEN ST
8	8:03 AM	8:04 AM	BIRCH RD
9		8:09 AM	HIGHWAY 1 & WEST BOTTOM
10	8:12 AM	8:13 AM	HIGHWAY 1 & BURNT BERRY RESORT
11		8:14 AM	FORESTRY STATION
12		8:23 AM	326 LITTLE BAY RD
13		8:24 AM	BOYLES CRES & BROWNS AVE
14	8:26 AM	8:27 AM	SHEARBOOM RD & BROWNS AVE
15	8:30 AM	8:32 AM	Indian River High School Driveway

Start Time: 7:54 AM

Generated: 2024-01-03 10:11 AM 1 of 30

### Route: BV 11 Run: IRH 11 AM



Generated: 2024-01-03 10:11 AM 2 of 30

### Route: BV 11 Run: IRH 11 PM

Route: BV 11 Operator: Gov (Baie Verte)

Vehicle: 332-15 Description:

Schools: Indian River High School (171)

Run: IRH 11 PM Description:

Stops: 14 Start Time: 2:55 PM End Time: 3:49 PM

Schools: Indian River High School

	Arrival	Departure	Description
1 2	2:55 PM	3:10 PM	Indian River High School Driveway
2	3:13 PM	3:14 PM	SHEARBOOM RD & BROWNS AVE
3 3	3:16 PM		BOYLES CRES & BROWNS AVE
4	3:17 PM	3:18 PM	326 LITTLE BAY RD
5	3:26 PM	3:27 PM	FORESTRY STATION
6	3:28 PM	3:29 PM	HIGHWAY 1 & BURNT BERRY RESORT
7	3:35 PM		BIRCH RD
8 3	3:40 PM		48 ASPEN ST
9 3	3:42 PM	3:43 PM	MAIN ST & PREMIER DR
10	3:43 PM	3:44 PM	51 MAIN ST
11 3	3:44 PM	3:45 PM	10 HIGHWAY 380
12	3:45 PM		SPRING COVE RD & HIGHWAY 380
13	3:47 PM	3:48 PM	114 MAIN ST
14	3:48 PM	3:49 PM	MAIN ST & BOYLES LANE

Generated: 2024-01-03 10:11 AM 4 of 30

### Route: BV 11 Run: IRH 11 PM



Generated: 2024-01-03 10:11 AM 5 of 30

### Route: BV 14 (M) Run: IRH 14A AM (M)

Route: BV 14 Operator: Gov (Baie Verte)

Vehicle: 222-12 Description:

Schools: Indian River High School (171), Indian River High School (171)

 Run: IRH 14A AM (M)
 Description:
 Variation: M

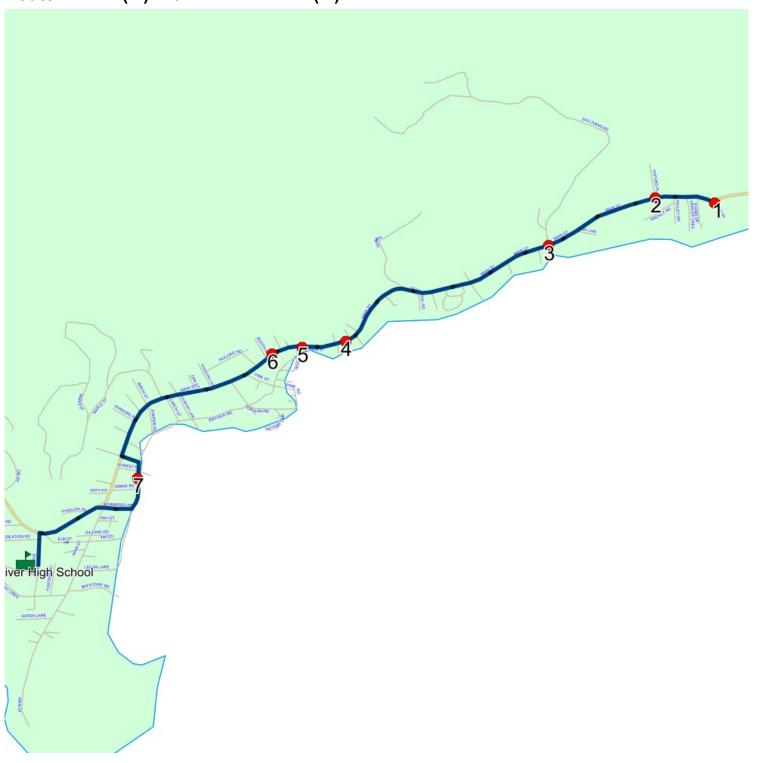
 Stops: 8
 Start Time: 8:05 AM
 End Time: 8:22 AM

Schools: Indian River High School

#	Arrival	Departure	Description	
1		8:05 AM	EAST END TURNAROUND	
2	8:06 AM	8:07 AM	377 MAIN ST	
3	8:08 AM	8:09 AM	Sullivan's Road/ Main Street	
4	8:11 AM	8:12 AM	299 Main Street	
5		8:13 AM	267 Main Street	
6	8:13 AM	8:14 AM	262 Main Street	
7		8:17 AM	56 BAYVIEW RD; SPRINGDALE; A0J	: 2024-06-30
8	8:20 AM	8:22 AM	Indian River High School Driveway	: 2024-06-30

Generated: 2024-01-03 10:11 AM 7 of 30

Route: BV 14 (M) Run: IRH 14A AM (M)



Generated: 2024-01-03 10:11 AM 8 of 30

### Route: BV 14 (TWRF) Run: IRH 14A AM (TWRF)

Route: BV 14 Operator: Gov (Baie Verte)

Vehicle: 222-12 Description:

Schools: Indian River High School (171), Indian River High School (171)

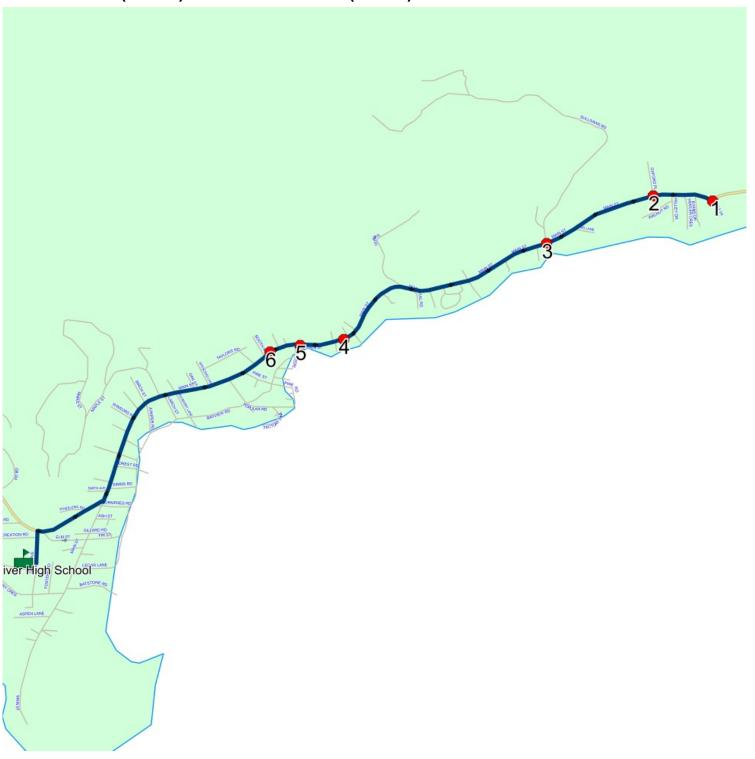
Run: IRH 14A AM (TWRF)Description:Variation: TWRFStops: 7Start Time: 8:07 AMEnd Time: 8:22 AM

Schools: Indian River High School

#	Arrival	Departure	Description	
1	8:07 AM	8:08 AM	EAST END TURNAROUND	
2	8:08 AM	8:09 AM	377 MAIN ST	
3	8:10 AM	8:11 AM	Sullivan's Road/ Main Street	
4	8:14 AM	8:15 AM	299 Main Street	
5		8:15 AM	267 Main Street	
6	8:16 AM	8:17 AM	262 Main Street	
7	8:20 AM	8:22 AM	Indian River High School Driveway	: 2024-06-30

Generated: 2024-01-03 10:11 AM 10 of 30

# Route: BV 14 (TWRF) Run: IRH 14A AM (TWRF)



Generated: 2024-01-03 10:11 AM 11 of 30

### Route: BV 14 (M) Run: IRH 14A PM (M)

Route: BV 14 Operator: Gov (Baie Verte)

Vehicle: 222-12 Description:

Schools: Indian River High School (171)

 Run: IRH 14A PM (M)
 Description:
 Variation: M

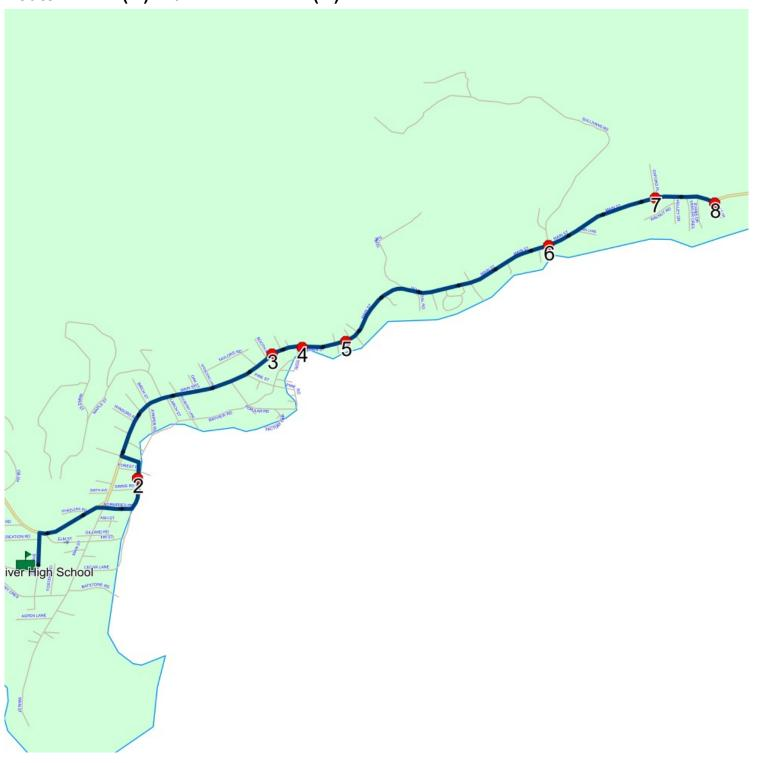
 Stops: 8
 Start Time: 3:22 PM
 End Time: 3:40 PM

Schools: Indian River High School

#	Arrival	Departure	Description	
1	3:22 PM	3:25 PM	Indian River High School Driveway	: 2024-06-30
2	3:27 PM	3:28 PM	56 BAYVIEW RD; SPRINGDALE; A0J	: 2024-06-30
3	3:31 PM	3:32 PM	262 Main Street	
4	3:32 PM		267 Main Street	
5	3:33 PM	3:34 PM	299 Main Street	
6	3:36 PM	3:37 PM	Sullivan's Road/ Main Street	
7	3:38 PM	3:39 PM	377 MAIN ST	
8	3:40 PM		EAST END TURNAROUND	

Generated: 2024-01-03 10:11 AM 13 of 30

Route: BV 14 (M) Run: IRH 14A PM (M)



Generated: 2024-01-03 10:11 AM 14 of 30

Route: BV 14 (TWRF) Run: IRH 14A PM (TWRF)

Route: BV 14 Operator: Gov (Baie Verte)

Vehicle: 222-12 Description:

Schools: Indian River High School (171)

 Run:
 IRH 14A PM (TWRF)
 Description:
 Variation:
 TWRF

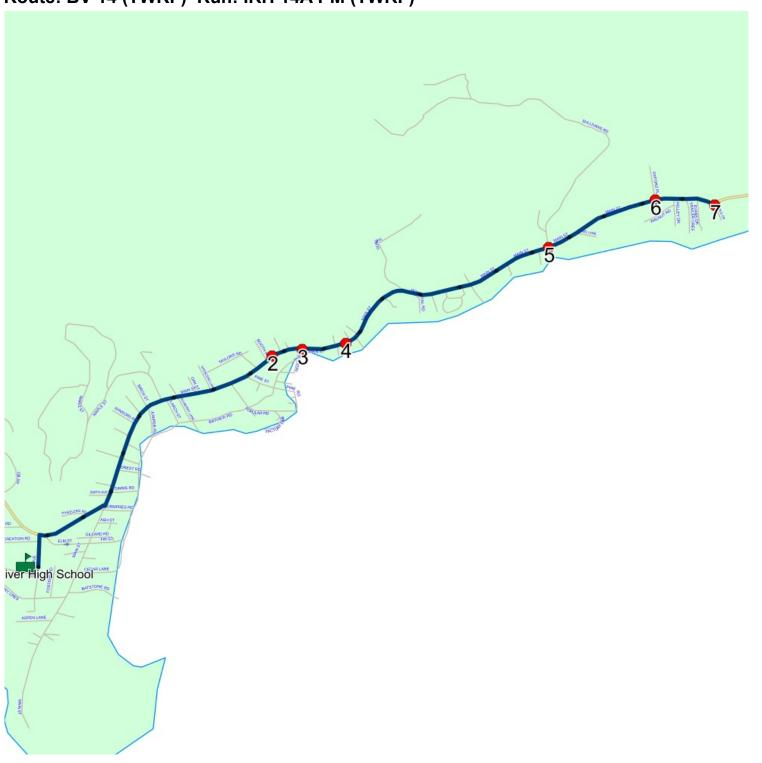
 Stops:
 7
 Start Time:
 3:22 PM
 End Time:
 3:38 PM

Schools: Indian River High School

#	Arrival	Departure	Description		
1	3:22 PM	3:25 PM	Indian River High School Driveway	: 2024-06-30	
2	3:28 PM	3:29 PM	262 Main Street		
3	3:30 PM		267 Main Street		
4	3:31 PM		299 Main Street		
5	3:34 PM	3:35 PM	Sullivan's Road/ Main Street		
6	3:36 PM	3:37 PM	377 MAIN ST		
7	3:38 PM		EAST END TURNAROUND		

Generated: 2024-01-03 10:11 AM 16 of 30

Route: BV 14 (TWRF) Run: IRH 14A PM (TWRF)



Generated: 2024-01-03 10:11 AM 17 of 30

#### Route: BV 10 Run: IRH/IRA 10 AM

Route: BV 10 Operator: Gov (Baie Verte)

Vehicle: 012-17 Description:

Schools: Indian River High School (171), Indian River Academy (409)

Run: IRH/IRA 10 AM Description:

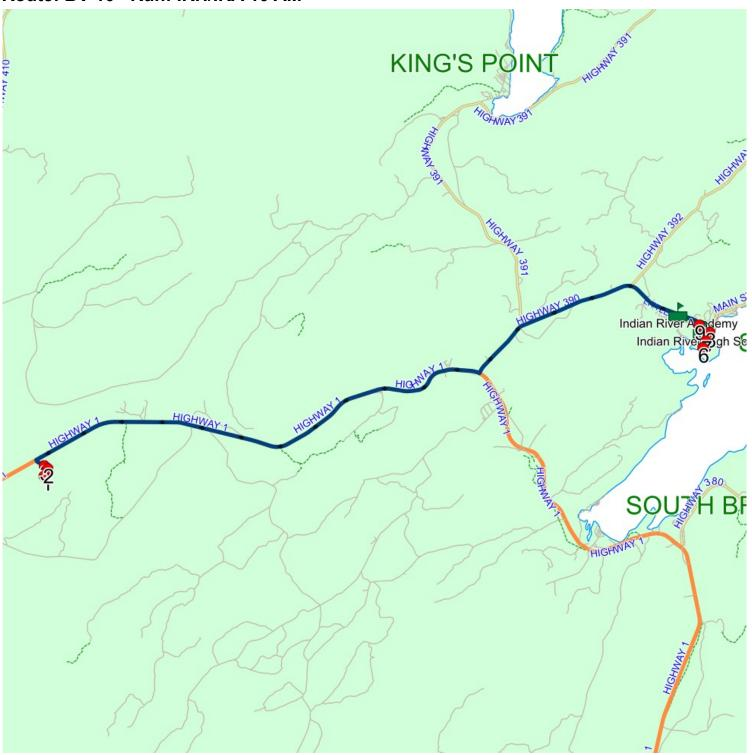
Stops: 10 Start Time: 7:51 AM End Time: 8:32 AM

Schools: Indian River High School, Indian River Academy

#	Arrival	Departure	Description
1	7:51 AM	7:52 AM	8 NEWTOWN RD
2		7:53 AM	MAIN RD & CHURCH RD
3		7:54 AM	MAIN RD & GREENWOOD AVE
4	8:19 AM	8:20 AM	Indian River High School Driveway
5		8:21 AM	CHERRY CRES & FOSTERS RD
6		8:24 AM	WEST END TURNAROUND
7	8:25 AM	8:26 AM	Aspen lane
8		8:27 AM	82 MAIN ST
9		8:29 AM	COURTESY STOP/FAMILY RESPONSIBILITY ZONE LITTLE BAY RD & CHERRY CRES
10	8:30 AM	8:32 AM	Indian River Academy

Generated: 2024-01-03 10:11 AM 19 of 30

## Route: BV 10 Run: IRH/IRA 10 AM



Generated: 2024-01-03 10:11 AM 20 of 30

#### Route: BV 10 Run: IRH/IRA 10 PM

Route: BV 10 Operator: Gov (Baie Verte)

Vehicle: 012-17 Description:

Schools: Indian River Academy (409), Indian River High School (171)

Run: IRH/IRA 10 PM Description:

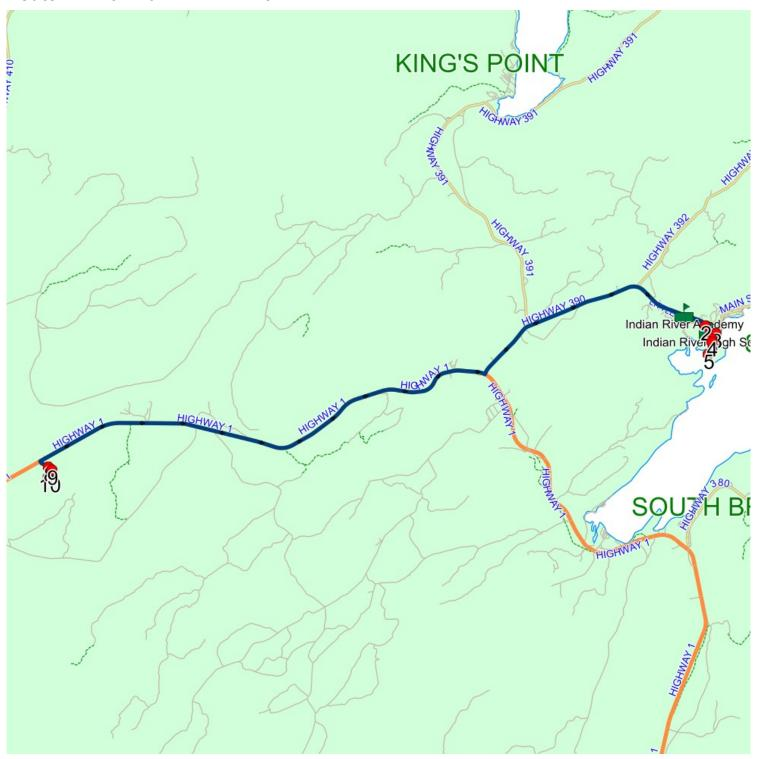
 Stops: 10
 Start Time: 2:55 PM
 End Time: 3:49 PM

Schools: Indian River Academy, Indian River High School

#	Arrival	Departure	Description
1	2:55 PM	3:10 PM	Indian River Academy
2	3:11 PM		COURTESY STOP/FAMILY RESPONSIBILITY ZONE LITTLE BAY RD & CHERRY CRES
3	3:12 PM	3:13 PM	82 MAIN ST
4	3:14 PM	3:15 PM	Aspen lane
5	3:16 PM		WEST END TURNAROUND
6	3:19 PM	3:20 PM	CHERRY CRES & FOSTERS RD
7	3:20 PM	3:21 PM	Indian River High School Driveway
8	3:46 PM		MAIN RD & GREENWOOD AVE
9	3:47 PM		MAIN RD & CHURCH RD
10	3:49 PM		8 NEWTOWN RD

Generated: 2024-01-03 10:11 AM 22 of 30

#### Route: BV 10 Run: IRH/IRA 10 PM



Generated: 2024-01-03 10:11 AM 23 of 30

#### Route: BV 13 Run: IRH/IRA 13 AM

Route: BV 13 Operator: Gov (Baie Verte)

Vehicle: 009-17 Description:

Schools: Indian River Academy (409), Indian River High School (171)

Run: IRH/IRA 13 AM Description: Beachside / Little Bay / St. Patrick

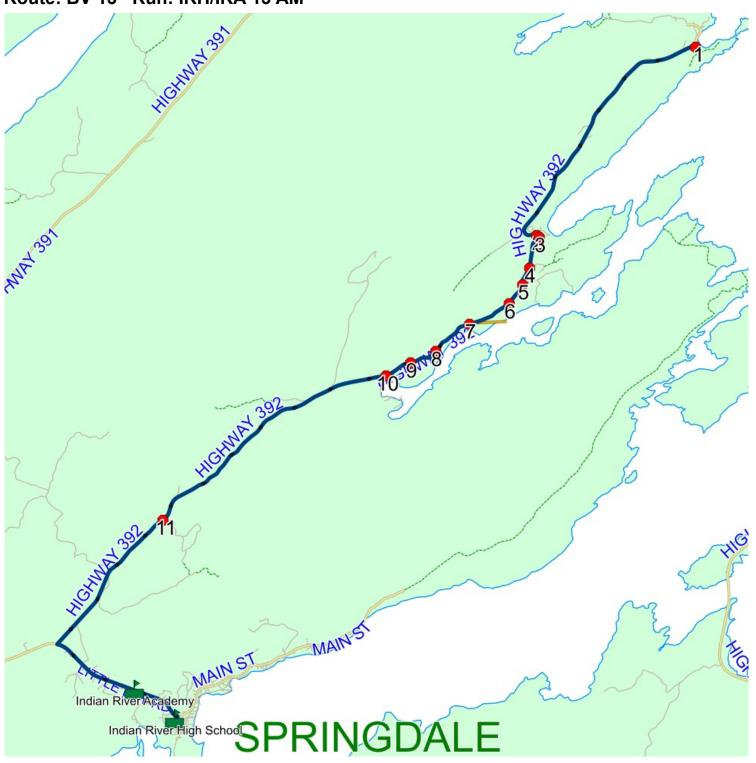
Stops: 13 Start Time: 7:55 AM End Time: 8:34 AM

Schools: Indian River Academy, Indian River High School

#	Arrival	Departure	Description	
1	7:55 AM	7:56 AM	PENTECOSTAL CHURCH BEACHSIDE	
2		8:04 AM	BUS SHELTER LITTLE BAY	
3	8:05 AM	8:06 AM	2 ASPEN RD; LITTLE BAY; A0J : 2024-06-30	
4	8:08 AM	8:09 AM	TOP OF MINE HILL	
5		8:09 AM	COFFEE COVE RD ST PATRICKS	
6	8:10 AM	8:11 AM	81 HIGHWAY 392; ST PATRICKS; A0J	
7		8:12 AM	BUS SHELTER - MIDDLE OF ST PATRICKS	
8		8:14 AM	HIGHWAY 392 & BAKERS LN; ST PATRICKS	
9		8:15 AM	17 MAIN ST - WHITE HOUSE WITH GARAGE & METAL ROOF	
10		8:16 AM	BUS SHELTER ST PATRICKS	
11		8:23 AM	DAVIES POND	
12	8:30 AM	8:31 AM	Indian River Academy Driveway	
13	8:33 AM	8:34 AM	Indian River High School Driveway	

Generated: 2024-01-03 10:11 AM 25 of 30





Generated: 2024-01-03 10:11 AM 26 of 30

#### Route: BV 13 Run: IRH/IRA 13 PM

Route: BV 13 Operator: Gov (Baie Verte)

Vehicle: 009-17 Description:

Schools: Indian River Academy (409), Indian River High School (171)

Run: IRH/IRA 13 PM Description: Beachside / Little Bay / St. Patrick

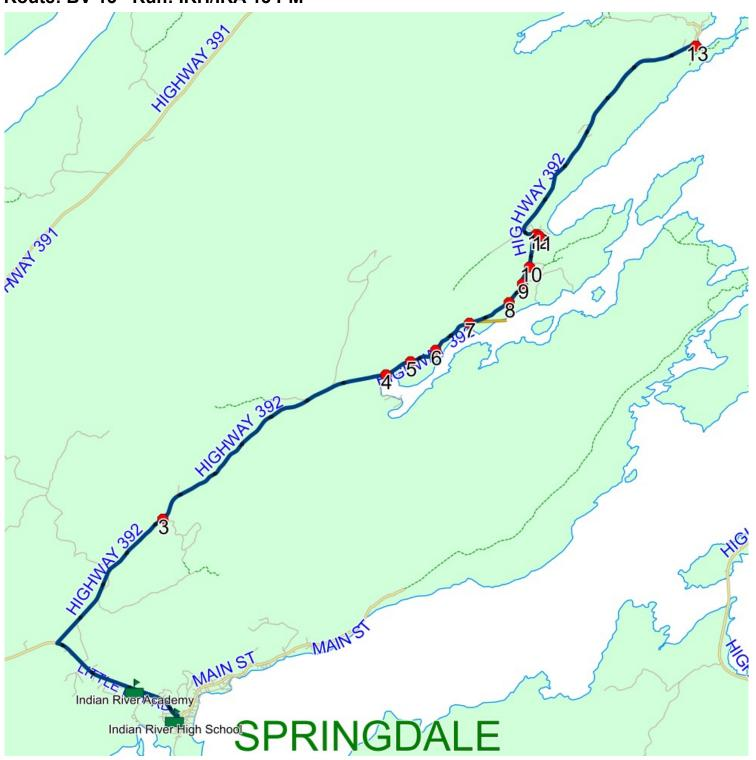
Stops: 13 Start Time: 2:55 PM End Time: 3:52 PM

Schools: Indian River Academy, Indian River High School

#	Arrival	Departure	Description	
1	2:55 PM	3:10 PM	Indian River Academy Driveway	
2	3:12 PM	3:13 PM	Indian River High School Driveway	
3	3:22 PM	3:23 PM	DAVIES POND	
4	3:29 PM	3:30 PM	BUS SHELTER ST PATRICKS	
5	3:31 PM		17 MAIN ST - WHITE HOUSE WITH GARAGE & METAL ROOF	
6	3:32 PM		HIGHWAY 392 & BAKERS LN; ST PATRICKS	
7	3:33 PM	3:34 PM	BUS SHELTER - MIDDLE OF ST PATRICKS	
8	3:35 PM	3:36 PM	81 HIGHWAY 392; ST PATRICKS; A0J	
9	3:36 PM	3:37 PM	COFFEE COVE RD ST PATRICKS	
10	3:38 PM		TOP OF MINE HILL	
11	3:40 PM		2 ASPEN RD; LITTLE BAY; A0J	: 2024-06-30
12	3:42 PM	3:43 PM	BUS SHELTER LITTLE BAY	
13	3:51 PM	3:52 PM	PENTECOSTAL CHURCH BEACHSIDE	

Generated: 2024-01-03 10:11 AM 28 of 30





Generated: 2024-01-03 10:11 AM 29 of 30